Central Valley MONITORING DIRECTORY

"Numerous water monitoring efforts are conducted by local, state, and federal agencies, regulated entities, and citizen monitoring groups. Many of these efforts are uncoordinated, and as a result funds and information are not being used as effectively as they could be. In addition, redundant monitoring activities can occur because of a lack of basic information relative to the scope of monitoring activities throughout the state. For example, there are 100 water quality monitoring efforts underway in the Central Valley alone, and coordination is minimal."

(from Senate Bill 1070)

REGIONAL PERSPECTIVE

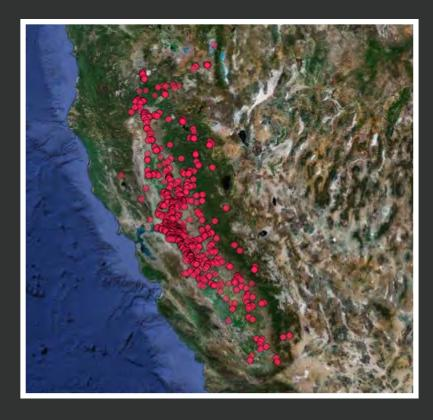
There are several dozen groups monitoring water quality in the Central Valley, including federal and state agencies, local water agencies, and regulated dischargers. In addition, there are many smaller monitoring efforts throughout the region conducted by watershed and citizen's groups. In a series of stakeholder interviews, we heard from several of these groups that they do not have a good sense of who else is monitoring what and where in the region. Most of the interviewed stakeholders agreed that an online resource would be a useful tool for finding out such information.

WHAT IT IS

The Central Valley Monitoring Directory is an online resource for basic information relative to the scope and extent of regional monitoring activities. It provides access to surface water monitoring program information and metadata.

PURPOSE

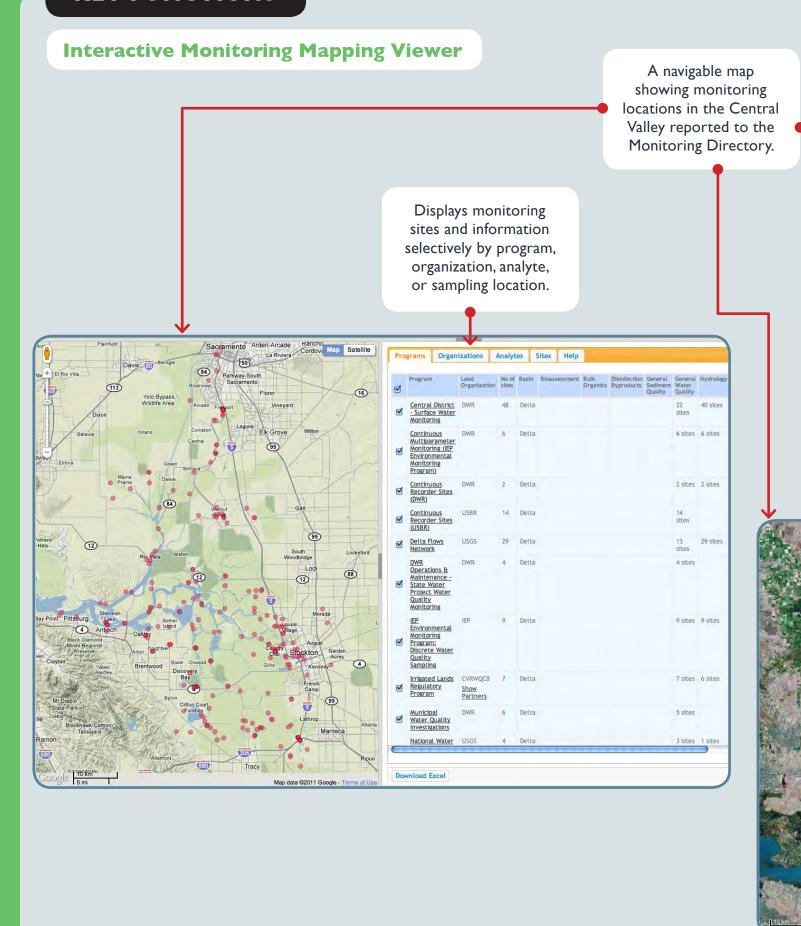
Promote and facilitate improved coordination of water monitoring across the region.

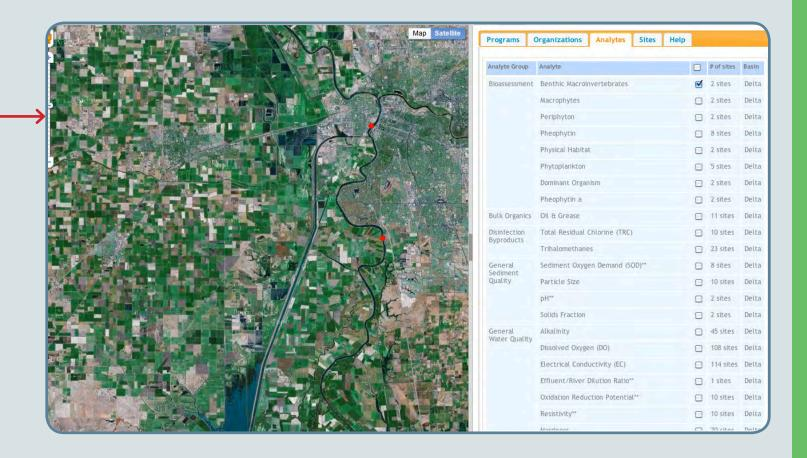


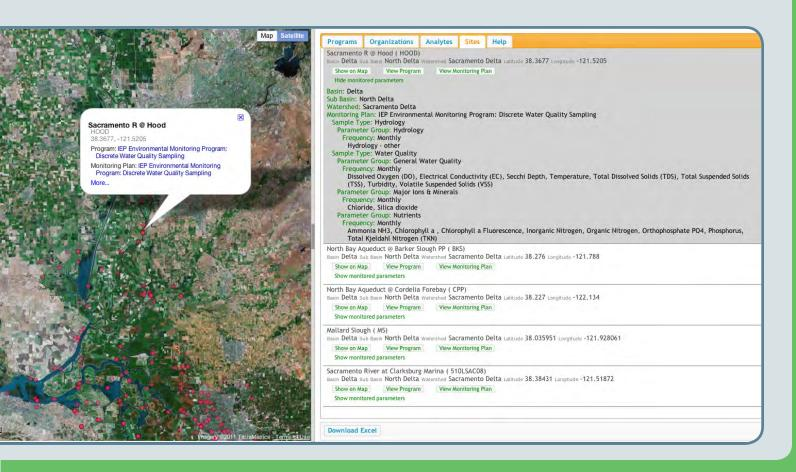
Objectives

- Provide an up-to-date online directory for information on ongoing water quality monitoring efforts in the Central Valley;
- Make it easier and less time consuming for regulatory agency staff and other monitoring groups and data users to find and track information about ongoing surface water monitoring activities in the region;
- Provide a low-maintenance, interactive online resource that can be self-populated and continuously updated by participants as new efforts emerge and others are discontinued.

KEY FUNCTIONS







KEY FUNCTIONS

Searchable Directory

A listing of monitoring programs reported to the Monitoring Directory. Browse directory tables by program listings or use the map to call out stations of interest and retrieve program information, metadata, contacts and links, and sampling locations.



4	Program	Lead Organization		Basin	Bioassessment	Disinfection Byproducts	General Sediment Quality	Water	Hydrology	Major Ions & Minerals		Trace	New & Emerging Contaminants	Nutrients
	Central District - Surface Water Monitoring	DWR	48	Delta				22 sites	40 sites					
Ø	Continuous Multiparameter Monitoring (IEP Environmental Monitoring Program)	DWR	6	Delta				6 sites	6 sites	1 sites				6 sites
	Continuous Recorder Sites (DWR)	DWR	2	Delta				2 sites	2 sites					
⋖	Continuous Recorder Sites (USBR)	USBR	14	Delta				14 sites						
	Delta Flows Network	USGS	29	Delta				13 sites	29 sites					2 sites
Ø	DWR Operations & Maintenance - State Water Project Water Quality Monitoring	DWR	4	Delta				4 sites		4 sites	4 sites	4 sites		4 sites
Ø	EP Environmental Monitoring Program: Discrete Water Quality Sampling	IEP	9	Delta				9 sites	9 sites	7 sites				9 sites
⋖	Irrigated Lands Regulatory Program	CVRWQCB Show Partners	7	Delta				7 sites	6 sites	2 sites		1 sites		7 sites
⋖	Municipal Water Quality Investigations	DWR	6	Delta				5 sites		5 sites				5 sites
	National Water Quality Assessment	USGS	4	Delta				3 sites	1 sites	1 sites				4 sites



Program Information pages

Each program has its own pages, providing information on monitoring plans, objectives, contacts, sites, analytes, and data availability.

onitoring Program (SWAMP) - Central

Basins & sub-basins monitored

• Delta (North Delta, South

Delta (North Detia, Delta)
 San Joaquin River (Lower San Joaquin River (Lower San Joaquin River, Northeast Basin, Eastside, East Valley Floor, Grasslands, Westside)
 Sacramento River (Sacramento River)
 Tulare Lake (Tulare Lake)

01/01/1999

1) To evaluate whether the most limiting beneficial uses in a specific water body are being protected and help identify sources of potential impairment. 2) Determine, over time, if implementation efforts are improving water quality. Data collected is also used to support the Salt & Boron and Selenium TMD, personal. TMDL programs.

ntegrator Sites

itary Grasslands Bypass Project Monitoring



Central Valley Monitoring Directory Monitoring Plan Info

Surface Water Ambient Monitoring Program (SWAMP) - Central Valley
Seasonal Trend Monitoring at Central Valley Integrator Sites

Organization Central Valley Regional Water Quality Control Board

Program website

Plan contact

Alisha Wenzel 916-464-4717 awenzel@waterboards.ca.gov

Start date 01/01/2009

End date None

Objectives Monitoring is designed to answer the following questions: (1) What is the spatial variability of ambient water quality (1) what is the spatial variability of ambient water quality in the Central Valley? (2) What is the seasonal variability of ambient water quality in the Central Valley? (3) Is there evidence beneficial uses are not being protected? The sites that comprise this project are intended to serve as a long-term framework for a Central Valley trend monitoring program.

Annual budget None

- Basins & sub-basins monitored

 Delta (North Delta, South Delta)

 San Joaquin River, (Lower San Joaquin River, Northeast Basin, Southeast Basin, Eastside, Fast Valley Floor East Valley Floor, Grasslands, Westside)

Download Excel

- Sacramento River
- Tulare Lake (Tulare Lake)

Return to Program Surface Water Ambient Monitoring Program (SWAMP) - Central Valley

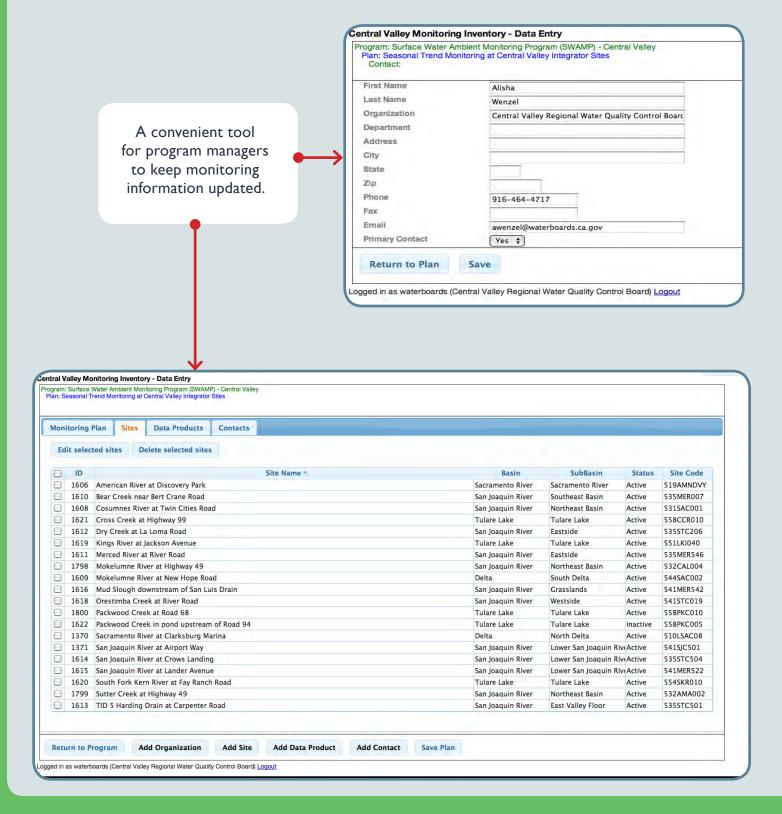


Name	Code	Latitude	Longitude	Map
American River at Discovery Park	519AMNDVY	38.60094	-121.50550	locate
Bear Creek near Bert Crane Road	535MER007	37.25556	-120.65194	locate
Cosumnes River at Twin Cities Road	531SAC001	38.29083	-121.37583	locate
Cross Creek at Highway 99	558CCR010	36.40437	-119.45697	locate
Dry Creek at La Loma Road	535STC206	37.64568	-120.98081	locate
Kings River at Jackson Avenue	551LKI040	36.25580	-119.85510	locate
Merced River at River Road	535MER546	37.34972	-120.95778	locate
Mokelumne River at Highway 49	532CAL004	38.31250	-120.72083	locate
Mokelumne River at New Hope Road	544SAC002	38.23611	-121.41889	locate
Mud Slough downstream of San Luis Drain	541MER542	37.26388889	-120.9061111	locate
Orestimba Creek at River Road	541STC019	37.41389	-121.01417	locate
Packwood Creek at Road 68	558PKC010	36.269	-119.4211	locate
Sacramento River at Clarksburg Marina	510LSAC08	38.38431	-121.51872	locate
San Joaquin River at Airport Way	541SJC501	37.6756	-121.2642	locate
San Joaquin River at Crows Landing	535STC504	37.431944444444	-121.011666666667	locate
Showing 1 to 15 of 20 entries			Search:	× 1

Parameters Monitored		
Group	* Parameters	Frequency
General Water Quality	Dissolved Oxygen (DO), Electrical Conductivity (EC), pH, Specific Conductance [EC @ 25 deg C], Temperature, Turbidity	Quarterly
Organic Carbon (OC)	Dissolved Organic Carbon (DOC), Total Organic Carbon (TOC), undefined	Quarterly
Pathogens & Bacteria	E. coli, Total Coliforms	Quarterly
Showing 1 to 3 of 3 entries	Search:	4 F

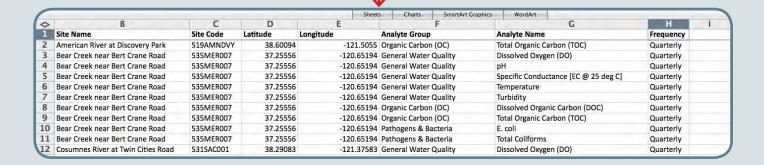
Item	Available Online	URL	Available by Request	Comment
Fact Sheets	Yes	http://www.waterboards.ca.gov/	Yes	
Monitoring Plan	Yes	http://www.waterboards.ca.gov/	Yes	
Showing 1 to 2	of 2 entries		Search:	- 19

Password-Protected User Domains for Adding/Updating Monitoring Program Information



Excel summary tables

Metadata obtained from program information pages or searches using the mapping viewer can be downloaded in Excel format.



POSSIBLE FUTURE DIRECTIONS

Expansion to entire State

The State Water Resources Control Board's Surface Water Ambient Monitoring Program (SWAMP) is evaluating the possibility. SWAMP funds have been tentatively set aside.

Integration with ecological monitoring inventory

Proposed as part of the Interagency Ecological Program (IEP) initiative to create an "aquatic science inventory" of existing and planned science and monitoring programs in the San Francisco Estuary, Central Valley, and nearby coastal ocean.

FOR MORE INFORMATION, CONTACT:

Thomas Jabusch
Phone: (510) 746-7340
Email: thomas@aquaticscience.org

4911 Central Avenue Richmond, CA 94804

AQUATIC SCIENCE CENTER

TECHNICAL SUPPORT CONTACT:

(adding or editing monitoring program information)

Anne Littlejohn
Phone: (916) 464-4840
Email: alittlejohn@waterboards.ca.gov
or
Calvin Yang
Phone: (916) 464-4730
Email: ccyang@waterboards.ca.gov

