



Water Data Spectrum

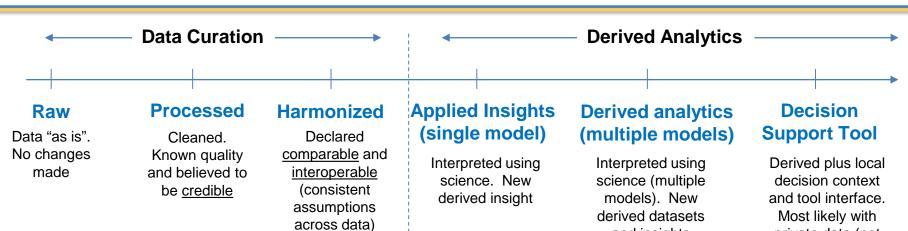
Presentation to the California Water Quality Monitoring Council

Glen Low Co-Founder, The Earth Genome

June 6th, 2019



CA Water Data: Spectrum From Data to Derived Analytics



private data (not

just public)

and insights

Examples					
			<u>Groundwater</u>		
GW tabular data (local well data)	Graphs of water levels over time	DWR CASGEM public portal (maps/visuals)	GW contour maps (GICIMA)	Conjunctive water use for GW/SW (texture model, numerical model)	TBD: Flood-MAR DST to estimate GW recharge via flood waters
			Water Quality		
Water sample	WQ report	MyWaterQuality. ca.gov	WQ/ ecological mapping	Environmental flow/ ecology/ quality	TBD: Environmental flows DST to optimize strategies (WQ/eflows benefits)

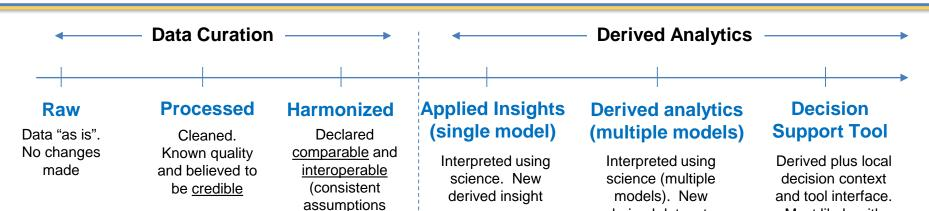


CA Water Quality Monitoring Council What role should it play along the spectrum?



Most likely with

private data (not just public)



derived datasets

and insights

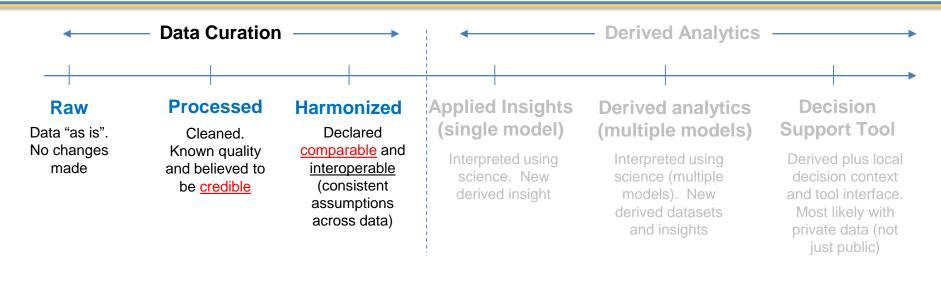
Key Questions:

1) Where should the Council play? How far to the right? Note: Moving further to the right increases costs, value, and risks (at varying levels)

across data)

- 2) How should the Council best handle data curation challenges given monitoring done by many players at state/regional/local levels?
- 3) How should Council address <u>derived analytics</u>, given desire to inform "management decisions"?

Environmental DataThe 5 C's of Data Curation



5 C's of Data Curation

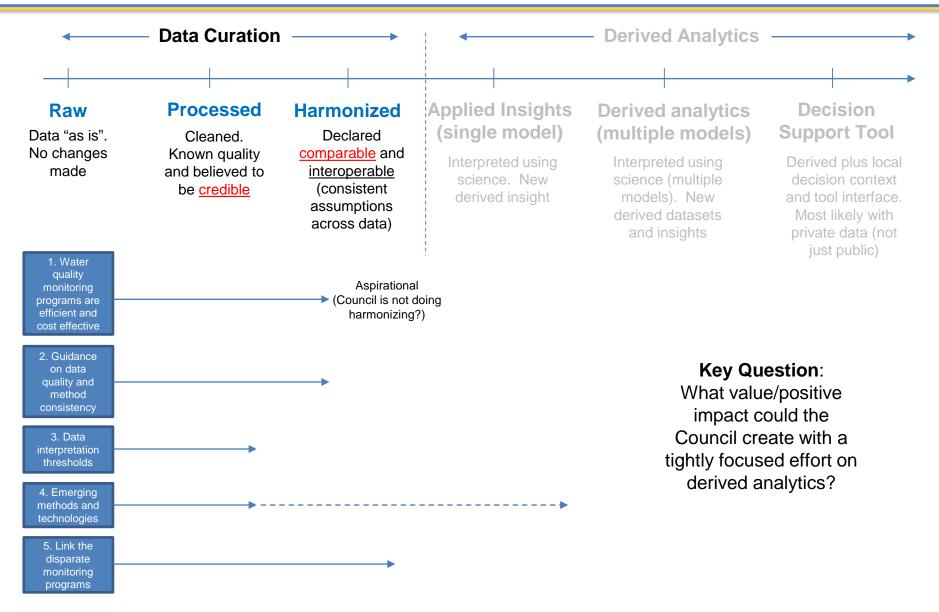
- 1. <u>Credible</u>. Believed to be usable and reliable. Key concept: "authoritative" datasets
- 2. Comparable. Can be used in combination with other relevant datasets
- 3. Complete. Creates a full set of data in a defined area (e.g. complete local dataset)
- 4. <u>Comprehensive</u>. Creates a set of data that spans all areas or regions (e.g. state and local)
- 5. Cost-Effective. Data is collected and made discoverable/accessible/usable at low cost

CA Water Quality Monitoring Council Five Strategic Focus Areas

The Top 5 Areas Where the CA Water Quality Monitoring Council has Expertise and can Add Value to the State

- The Council is a vehicle for determining if water quality monitoring <u>programs are</u> designed and implemented to adequately address management questions in an <u>efficient and cost-effective</u> <u>manner</u>. <u>Complete</u> <u>Cost Effective</u>
- 2. The Council establishes <u>guidance on data quality and method consistency</u> for established monitoring programs across the state. Comparable Credible
- The Council can identify where <u>data interpretation thresholds</u> are needed and help provide recommendations on what those thresholds could be. <u>Credible</u>
- 4. The Council can identify <u>emerging methods and technologies</u> and offer guidance on how those should be developed to answer current and future management questions. <u>Credible</u> <u>Comprehensive</u>
- 5. The Council <u>can link the disparate monitoring programs</u> from local and regional entities that conduct the majority of monitoring across the state. Complete Comprehensive

Council's Five Strategic Focus Areas Possible Placement Along the Spectrum?






Executive Order N-10-19

"..shall together prepare a water resilience portfolio that meets the needs of California's communities, economy and environment through the 21st century."







Most notable sections of EO for the Council

- 2b. Existing water quality of our aquifers, rivers, lakes and beaches 2g. Expansion of the state's drinking water program to ensure all communities have access to clean, safe and affordable drinking water
- Does 2b and 2g require greater effort on <u>harmonized</u> water quality data? Does a "water resilience portfolio" and "identify key priorities" suggest that some sort of <u>derived analytics</u> is required?

CA Water Quality Monitoring Council How do we transform data into information (and more)?

The Council "...plays an important role in turning data from multiple programs into comparable information to inform management decisions"

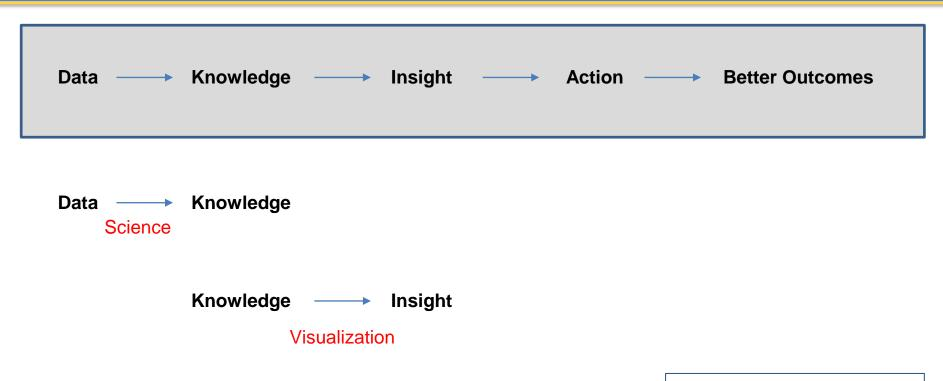
"...but data itself is not useful unless it can be analyzed and **transformed into information**."





But how do you get all the way from data to better outcomes?

What's needed: Translate data into better outcomes



Insight Action

Decision Context

Key Question for Council:

Do you compile and curate list of key management decisions? If not the Council, then who?

Action Better Outcomes
End Users

Key Question for Council:

Is there direct interaction between Council and end users? Who do end users work with today?



Water Quality Potential for Decision Support Tool?

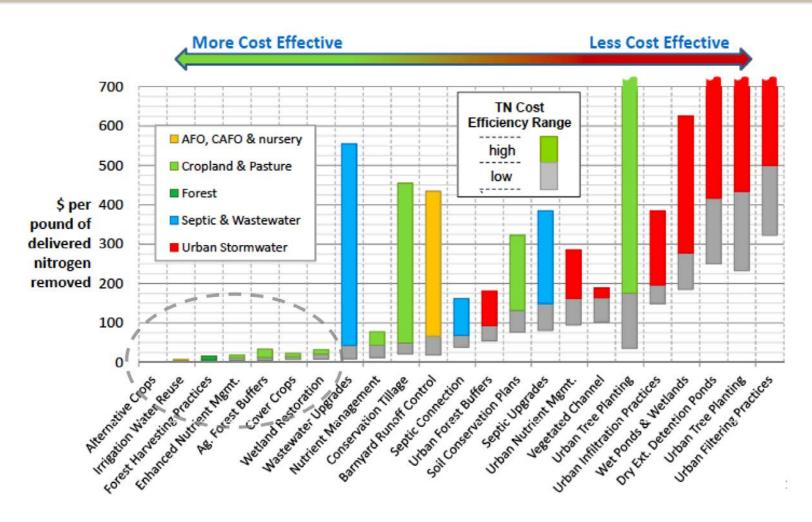
- **Solutions**. Focused on identifying best actions that most cost effectively improve water quality
- Scenarios. Allow unlimited scenarios, with user adjustable parameters (given varying assumptions)
- **Portfolio**. Enables comparisons of full portfolio of possible actions, across both where and when
- **Multi-benefit.** Allows true multi-benefit assessments, including ecological, social, financials, etc.
- **Decisions.** Is used by local stakeholders for actual "management decisions" (Data → Better Outcomes)
- Monitoring. Allows for ongoing monitoring and verification to ensure actual outcomes matched estimates



Results in a water quality use case success story that creates greater demand and "pull" for data coordination and applied science (across state/regional/local monitoring organizations)

Appendix

Water Quality Possible strategies to include in a DST?



Source: Maryland Department of Environment Study, 2013
Source: Agricultural BMP Handbook for Minnesota, 2012